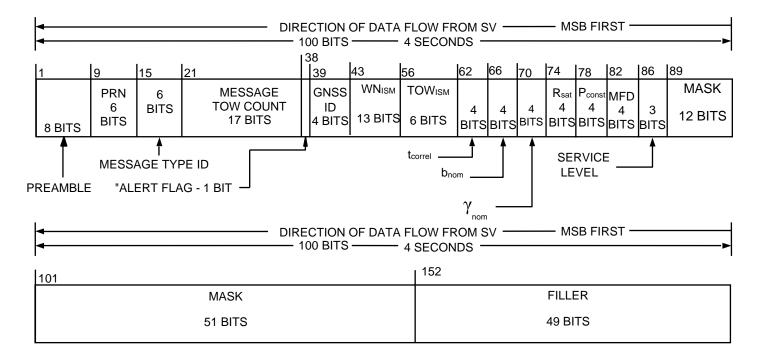
	CHANGE NOT	ICE		
Affected Document: IS-GPS-200 Rev N	IRN/SCN Number XXX-XXXX-XXX		Date: DD-MMM-YYYY	
Authority: RFC-000519	Proposed Change Notice PCN-IS-200N_RFC519		Date: 22-OCT-2024	
Document Title: NAVSTAR GPS	Space Segment/Navigation Use	r Segment Interfaces		
RFC Title: Civil Integrity Support	Message (ISM) Formats			
Reason For Change (Driver): Complete the Civil Integrity Suppor needs in support of RTCA/DO-401. (Pre-RFC-1200, Pre-RFC 1269, pa Description of Change: Expand and update current related n 1. L2C and L5 CNAV MT-40 2. L1C Subframe 3 Page 8 (I	A and EUROCAE/ED-259B. rtial Pre-RFC-1326) requirements to build solid defin (IS-GPS-200, IS-GPS-705)			
Authored By: RE: Tony Anthony		Checked By: RE: J	ason Bolger	
AUTHORIZED SIGNATURES	REPRESE	NTING	DATE	
N/A	PNT Technical Director, Mil Executive Office, Space Sys	C C		
DISTRIBUTION STATEMENT	A: Approved for Public Re	lease. Distribution Is Unl	imited.	
THIS DOCUMENT SPECIFIES TECH AND NOTHING HEREIN CONTAIN	-	Interface Contr SAIC (GF		

IS200-1808:

Section Number:

30.3.3.0-30

WAS:



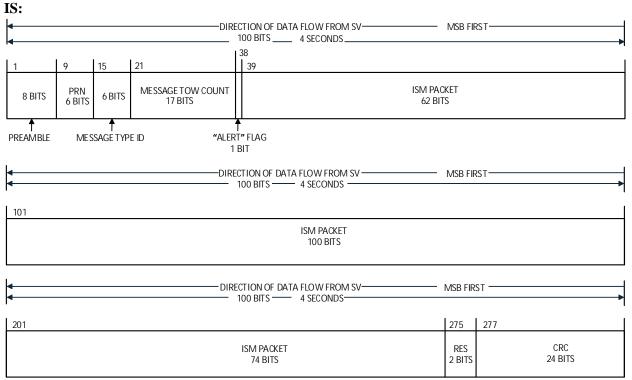
<	- DIRECTION OF DATA FLOW FROM SV MS 100 BITS 4 SECONDS	SB FIRST
201	245	277
FILLER	ISM CRC	CRC
44 BITS	32 BITS	24 BITS

* MESSAGE TOW COUNT = 17 MSBs OF ACTUAL TOW COUNT AT START OF NEXT 12-SECOND MESSAGE

Redlines:

<graphic not available>

- Replaced the GNSS ID through ISM CRC with a 236 bit ISM Packet
- Added two Reserved bits as filler



* MESSAGE TOW COUNT = 17 MSBs OF ACTUAL TOW COUNT AT START OF NEXT 12-SECOND MESSAGE

Rationale:

10/8/2024 CRM #58 Copy paste error resulted in a mistaken 6-SECOND MESSAGE instead of the correct 12-SECOND MESSAGE (T. Anthony)

CRM #58 9/27/2024 Comment at the bottom should read "12-SECOND MESSAGE" instead of "6..." (T. Anthony) Per the 2023 PICWG Special Topic, The two Reserved bits were added so the MT-40s and SF 3 Page 8 could have exactly the same bit pattern for the ISM Parameters. Because of this same bit pattern, at TIM #1, decided to repackage the ISM Parameters into the ISM Packet which changed out most fields in MT-40 for a single ISM Packet (T. Anthony)

IS200-1764:

Section Number:

30.3.3.10.0-1

WAS:

Figure 30-14a contains the structure of Message Type 40, Integrity Support Message (ISM). The contents of Message Type 40 are defined below, followed by material pertinent to the use of the ISM data. Users who implement Advanced Receiver Autonomous Integrity Monitoring (ARAIM) may use these parameters for the ARAIM algorithm as referenced in future TSO and MSO.

Object Type: <blank>

Redlines:

Figure 30-14a contains the structure of Message Type 40, Integrity Support Message (ISM).as Thedepicted contents in of Figure Message 30-14a Typeshall 40contain are the defined parameters below; related followed to by GNSS material constellation pertinent and to satellite the integrity use parameters of used the for ISMARAIM data algorithms. Users who This implement message Advanced contains Receiver a Autonomous 236-bit Integrity Monitoring ISM (ARAIM) Packet may (see use Figure these 30-17) parameters common for among the all ARAIM GPS algorithm Civil assignals referenced that incarry future Integrity TSOS upport and Data MSO (ISD).

Object Type: <<u>blank></u><u>Requirement</u>

IS:

Message Type 40, as depicted in Figure 30-14a shall contain the parameters related to GNSS constellation and satellite integrity parameters used for ARAIM algorithms. This message contains a 236-bit ISM Packet (see Figure 30-17) common among all GPS Civil signals that carry Integrity Support Data (ISD). *Object Type*: Requirement

Rationale:

10/25/2024: Per Govt AWG, ISD Subpackets were removed from ISM Message terminology causing another shuffling of text and moving the 2nd paragraph to IS200-1766. (T. Anthony)

10/8/2024 CRM #13, #29, #63 Completely reworked as part of the refactoring of the ISM/ISD. (T. Anthony) 8/21/2024: At TIM, decided to repackage the ISM Parameters into the ISM Packet/ISD Subpacket which changed most bits and replaced many occurrences of MT-40 with ISM Packet or GPS ISD Subpacket (T. Anthony) Per the 2023 PICWG Special Topic, ISM Packet and Message Type 40 content has been clarified to only applicable when the GNSS ID is equal to "0100" (GPS). (T. Anthony)

IS200-1765:

Section Number:

30.3.3.10.1

WAS:

Object Heading 30.3.3.10.1 ISM Parameter Content

Redlines:

Object Heading 30.3.3.10.1 ISMISD Parameter Content

IS:

Object Heading 30.3.3.10.1 ISD Parameter Content

Rationale:

10/8/2024 CRM #52 This section more correctly represent Integrity Support Data which is inside the Integrity Support Message. Ergo a change from ISM to ISD (T. Anthony)

IS200-2400:

Insertion below object IS200-1765

Section Number:

30.3.3.10.1.1

WAS:

<INSERTED OBJECT>

Redlines:

Object Heading 30.3.3.10.1.1 <u>ISM Packet</u> *Object Type:* <u>Header</u>

IS:

Object Heading 30.3.3.10.1.1 ISM Packet *Object Type*: Header

Rationale:

10/25/2024: Per Govt AWG, delineate the ISM Packet vx subpacket parameters more clearly. (T. Anthony)

IS200-1766:

Section Number:

30.3.3.10.1.1.0-1

WAS:

Message Type 40 shall contain the parameters related to GNSS constellation and satellite integrity parameters used for ARAIM algorithms.

Object Type: <blank>

Redlines:

Message The Type ISM 40Packet shall contain the parameters related to GNSS constellation and satellite integrity parameters.

<u>Users</u> <u>used</u> who implement Advanced Receiver Autonomous Integrity Monitoring (ARAIM), may use these parameters for the ARAIM algorithms algorithm as referenced in future TSO and MSO.

The ISM Packet contains the GNSS ID, and ISD data specific to the constellation's ISD needs. *Object Type*: <<u>blank</u>><u>Requirement</u>

IS:

The ISM Packet shall contain the parameters related to GNSS constellation and satellite integrity parameters.

Users who implement Advanced Receiver Autonomous Integrity Monitoring (ARAIM), may use these parameters for the ARAIM algorithm as referenced in future TSO and MSO.

The ISM Packet contains the GNSS ID, and ISD data specific to the constellation's ISD needs. *Object Type*: Requirement

Rationale:

10/25/2024 Per the AWG, more formally splitting the description of the ISM Packet from the ISM Packet Overlays, meant that the second paragraph had to me moved from the ISM description down to this ISM Packet. (T. Anthony) 10/28/2024 CRM #31, readjusted wording to as closely match the corresponding IS-GPS-705 and IS-GPS-800 wording as practical. (T. Anthony)

10/9/2024 This is part of the refactoring of the ISM sections as agreed on 10/4/2024. Also, needs to be a requirement (T. Anthony)

IS200-1768:

Section Number:

30.3.3.10.1.1.0-3

WAS:

The CS shall upload the current ISM parameters, when necessary, to the SVs *Object Type*:
blank>

Redlines:

Object Type: <<u>blank></u><u>Requirement</u>

IS:

Object Type: Requirement

Rationale:

10/9/2024 The refactored section 30.3.3.10 needs all requirements defined as Requirement. (T. Anthony)

IS200-2387:

Insertion after object IS200-1990

Section Number:

30.3.3.10.1.1.0-4

WAS:

<INSERTED OBJECT>

Redlines:

Object Type: Figure

(see IS: below)

IS:		
←	DIRECTION OF DATA FLOW FROM SV	
1 5		100
4 BITS	ISD DATA 96 BITS	
GNSS ID		
-	DIRECTION OF DATA FLOW FROM SV	
101		200
	ISD DATA 100 BITS	
H DIRECTION OF DATA FLOW FROM S S BITS	V - MSB FIRST	
201 ISD DATA 36 BITS	236	

Object Type: Figure

Rationale:

10/25/2024: Per Govt AWG, ISD Subpackets were removed from ISM Message terminology (T. Anthony) 10/9/2024 This is part of the refactoring of the ISM sections as agreed on 10/4/2024 (T. Anthony) 8/21/2024: At TIM, decided to repackage the ISM Parameters into the ISM Packet which caused this graphic to be created (T. Anthony)

IS200-2388:

Insertion after object IS200-2387

Section Number:

30.3.3.10.1.1.0-5

WAS:

<INSERTED OBJECT>

Redlines:

Figure 30-17 ISM Packet Object Type: Figure Caption

IS:

Figure 30-17 ISM Packet *Object Type*: Figure Caption

Rationale:

10/9/2024 This is part of the refactoring of the ISM sections as agreed on 10/4/2024 (T. Anthony) 8/21/2024: At TIM, decided to repackage the ISM Parameters into the ISM Packet which caused the above Figure and this Figure Caption to be created (T. Anthony)

IS200-1775:

Section Number:

30.3.3.10.1.1.1

WAS:

Object Heading 30.3.3.10.1.1.1 GNSS Constellation ID

Redlines:

Object Heading 30.3.3.10.1.1.1 GNSS Constellation-ID

IS:

Object Heading 30.3.3.10.1.1.1 GNSS ID

Rationale:

10/25/2024: Per Govt AWG, the GNSS ID was moved forward in the document to be directly under the ISM Packet. (T. Anthony)

10/14/2024 CRM #15 Removing the word Constellation which is implied and increases iniformity for identifying this parameter. (T. Anthony)

IS200-1776:

Section Number:

30.3.3.10.1.1.1.0-1

WAS:

Bits 39 through 42 of Message Type 40 shall identify the GNSS service to which the associated ISM parameters apply. *Object Type*:
 <

Redlines:

Bits <u>391</u> through <u>424</u> of <u>Messagethe</u> <u>TypeISM</u> <u>40Packet</u> shall identify the GNSS service to which the associated ISM parameters apply. Furthermore, the GNSS ID is used as a Packet Indicator to show which ISM Packet Overlay applies to the rest of the ISM Packet (see section 30.3.3.10.1.1). *Object Type*: <u> blank</u> Requirement

IS:

Bits 1 through 4 of the ISM Packet shall identify the GNSS service to which the associated ISM parameters apply. Furthermore, the GNSS ID is used as a Packet Indicator to show which ISM Packet Overlay applies to the rest of the ISM Packet (see section 30.3.3.10.1.1).

Object Type: Requirement

Rationale:

10/25/2024 Per the AWG, all Subpacket terminology has been removed. (T. Anthony) 9/3/2024 Finally change the bits and the enclosing object to "ISM Packet" and make this a Requirement (T. Anthony)

IS200-1777:

Section Number:

30.3.3.10.1.1.1.0-2

WAS:

The four bits are defined as follows:

0000 = No Data Available 0001 = Galileo 0010 = GLONASS 0011 = BeiDou 0100 = GPS 0101 = SBAS 0110 = QZSS 0111 = IRNSS 1000 through 1111 = Reserved for other systems *Object Type*: <blank>

Redlines:

The four bits are defined as follows:

0000 = No Data Available 0001 = GalileoReserved 0010 = GLONASSReserved 0011 = BeiDouReserved 0100 = GPS 0101 = SBASReserved 0110 = QZSSReserved 0111 = IRNSSReserved 1000 through 1111 = Reserved for other systems *Object Type*:

blank>Info-Only

IS:

The four bits are defined as follows:

0000 = No Data Available 0001 = Reserved 0010 = Reserved 0011 = Reserved 0100 = GPS 0101 = Reserved 0110 = Reserved 0111 = Reserved 1000 through 1111 = Reserved for other systems *Object Type*: Info-Only

Rationale:

10/08/2024 CRM #69 Change RESERVED to mixed case (T. Anthony) 08/21/2024: At TIM, confirmed that only "No Data Available" and GPS are valid values for GNSS ID within the ISM Packet inside MT-40 (T. Anthony)

IS200-1814:

Section Number:

30.3.3.10.1.1.1.0-3

WAS:

If users see four bits of '0000', users will ignore the entire ISM.

Redlines:

If users see four bits of '0000', users will ignore the entire ISM.

IS:

<DELETED OBJECT>

Rationale:

10/9/20214 CRM #68 With clarification that remaining contents of ISM Packet are reserved if GNSS ID is not equal to "0100", this (poorly worded) statement is being deleted. (T. Anthony)

IS200-2389:

Insertion below object IS200-1765

Section Number:

30.3.3.10.1.2

WAS:

<INSERTED OBJECT>

Redlines:

Object Heading 30.3.3.10.1.2 <u>ISM Packet Overlay Formats</u> *Object Type:* <u>Header</u>

IS:

Object Heading 30.3.3.10.1.2 ISM Packet Overlay Formats *Object Type*: Header

Rationale:

IS200-2392:

Insertion below object IS200-2389

Section Number:

30.3.3.10.1.2.0-1

WAS:

<INSERTED OBJECT>

Redlines:

This section describes the different constellation specific ISM Packet overlays that are currently defined to detail the ISD parameters inside bits 5 through 236 of the ISM Packet. Object Type: Requirement

IS:

This section describes the different constellation specific ISM Packet overlays that are currently defined to detail the ISD parameters inside bits 5 through 236 of the ISM Packet. *Object Type*: Requirement

Rationale:

10/25/2024: Per Govt AWG, ISD Subpackets were removed from ISM Message terminology. (T. Anthony) 10/9/2024 This is part of the refactoring of the ISM sections as agreed on 10/4/2024 (T. Anthony)

IS200-2390:

Insertion below object IS200-2389

Section Number:

30.3.3.10.1.2.1

WAS:

<INSERTED OBJECT>

Redlines:

Object Heading 30.3.3.10.1.2.1 <u>Test Packet – GNSS ID = 0000</u> *Object Type*: Header

IS:

Object Heading 30.3.3.10.1.2.1 Test Packet – GNSS ID = 0000 *Object Type*: Header

Rationale:

IS200-2393:

Insertion below object IS200-2390

Section Number:

30.3.3.10.1.2.1.0-1

WAS:

<INSERTED OBJECT>

Redlines:

The 236-bit Test Packet is applicable when GNSS ID = 0000 (see Figure 30-18). This packet is for test purposes and doesn't contain any data operationally useful to the ARAIM function. *Object Type*: Info-Only

IS:

The 236-bit Test Packet is applicable when GNSS ID = 0000 (see Figure 30-18). This packet is for test purposes and doesn't contain any data operationally useful to the ARAIM function. *Object Type*: Info-Only

Rationale:

10/25/2024: Per Govt AWG, ISD Subpackets were removed from ISM Message terminology. (T. Anthony) 10/9/2024 This is part of the refactoring of the ISM sections as agreed on 10/4/2024 (T. Anthony)

IS200-2394:

Insertion after object IS200-2393

Section Number:

30.3.3.10.1.2.1.0-2

WAS:

<INSERTED OBJECT>

Redlines:

If user equipment encounters this packet, it should be ignored. *Object Type*: Info-Only

IS:

If user equipment encounters this packet, it should be ignored. *Object Type*: Info-Only

Rationale:

IS200-2395:

Insertion after object IS200-2394

Section Number:

30.3.3.10.1.2.1.0-3

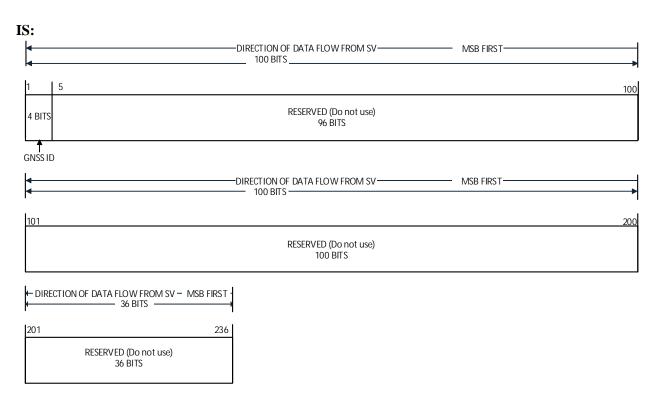
WAS:

<INSERTED OBJECT>

Redlines:

Object Type: Figure

(see IS: below)



Object Type: Figure

Rationale:

10/25/2024: Per Govt AWG, Subpackets were resized to include GNSS ID. (T. Anthony) 10/9/2024 This is part of the refactoring of the ISM sections as agreed on 10/4/2024 (T. Anthony)

IS200-2396:

Insertion after object IS200-2395

Section Number:

30.3.3.10.1.2.1.0-4

WAS:

<INSERTED OBJECT>

Redlines:

Figure 30-18 Test Packet Object Type: Figure Caption

IS:

Figure 30-18 Test Packet *Object Type*: Figure Caption

Rationale:

10/25/2024: Per Govt AWG, ISD Subpackets were removed from ISM Message terminology. (T. Anthony) 10/9/2024 This is part of the refactoring of the ISM sections as agreed on 10/4/2024 (T. Anthony)

IS200-2391:

Insertion after object IS200-2390

Section Number:

30.3.3.10.1.2.2

WAS:

<INSERTED OBJECT>

Redlines:

Object Heading 30.3.3.10.1.2.2 <u>GPS ISM Packet – GNSS ID = 0100</u> *Object Type:* <u>Header</u>

IS:

Object Heading 30.3.3.10.1.2.2 GPS ISM Packet – GNSS ID = 0100 *Object Type*: Header

Rationale:

10/25/2024 CRM #55 While discussing the bit numbers took in comment to change the field name to GPS PRN Inclusion Mask (T. Anthony)

IS200-2397:

Insertion below object IS200-2391

Section Number:

30.3.3.10.1.2.2.0-1

WAS:

<INSERTED OBJECT>

Redlines:

Each 236-bit GPS ISM Packet(see Figure 30-19) is applicable to a specific subset of SVs identified in the GPS PRN Inclusion Mask for the given Service Level, constellation identified by GNSS ID and start time. This packet is applicable only when GNSS ID = 0100.

Object Type: <u>Requirement</u>

IS:

Each 236-bit GPS ISM Packet(see Figure 30-19) is applicable to a specific subset of SVs identified in the GPS PRN Inclusion Mask for the given Service Level, constellation identified by GNSS ID and start time. This packet is applicable only when GNSS ID = 0100.

Object Type: Requirement

Rationale:

10/25/2024: Per Govt AWG, ISD Subpackets were removed from ISM Message terminology. (T. Anthony) 10/25/2024 CRM #55 While discussing the bit numbers took in comment to change the field name to GPS PRN Inclusion Mask. (T. Anthony)

10/9/2024 This is part of the refactoring of the ISM sections as agreed on 10/4/2024. (T. Anthony)

IS200-1767:

Section Number:

30.3.3.10.1.2.2.0-2

WAS:

The bit lengths, scale factors, ranges, and units of these parameters are given in Table 30-XIa.

Redlines:

The bit lengths, scale factors, ranges, and units of <u>this packet's</u> these parameters are given in Table 30-XIa. *Object Type:*-<<u>blank>Info-Only</u>

IS:

The bit lengths, scale factors, ranges, and units of this packet's parameters are given in Table 30-XIa.

Object Type: Info-Only

Rationale:

11/8/2024: At AWG finalized the naming of the owning object to GPS ISM packet, which further changed the wording for the owning object in this sentence. Also, moved this paragraph in the document to under GPS ISM Packet. (T. Anthony)

10/8/2024 CRM #14, #40, #63 Deleted because the data in this paragraph flowed better in IS200-1764. This was eventually reversed at AWG (T. Anthony)

8/21/2024: At TIM, decided to repackage the ISM Parameters into the ISM Packet which caused this paragraph to explain the ISM Parameters in a different way and refer to a new graphic for the ISM Packet (T. Anthony)

IS200-2398:

Insertion after object IS200-1767

Section Number:

30.3.3.10.1.2.2.0-3

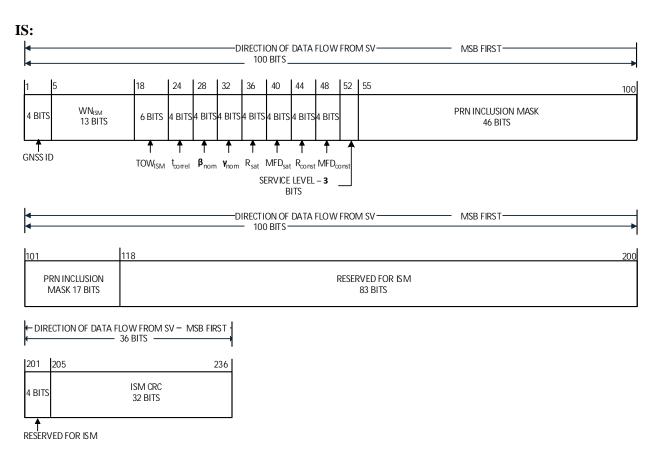
WAS:

<INSERTED OBJECT>

Redlines:

Object Type: Figure

(see IS: below)



Object Type: Figure

Rationale:

10/25/2024: Per Govt AWG, Subpackets were resized to include GNSS ID. (T. Anthony) the refactoring of the ISM sections as agreed on 10/4/2024 (T. Anthony)

IS200-2399:

Insertion after object IS200-2398

Section Number:

30.3.3.10.1.2.2.0-4

WAS:

<INSERTED OBJECT>

Redlines:

Figure 30-19 GPS ISM Packet Object Type: Figure Caption

IS:

Figure 30-19 GPS ISM Packet *Object Type*: Figure Caption

Rationale:

10/25/2024: Per Govt AWG, ISD Subpackets were removed from ISM Message terminology. (T. Anthony) 10/9/2024 This is part of the refactoring of the ISM sections as agreed on 10/4/2024 (T. Anthony)

IS200-1772:

Section Number:

30.3.3.10.1.2.2.0-4

WAS:

Table 30-XIa – ISM Parameters

Redlines:

Table 30-XIa – <u>GPS</u> ISM <u>Packet</u> Parameters

IS:

Table 30-XIa – GPS ISM Packet Parameters

Rationale:

10/25/2024 Per the Govt AWG, Subpacket terminology has been replaced. Also moved later to the GPS ISM Packet section. (T. Anyhony)

10/9/2024 This is part of the refactoring of the ISM sections as agreed on 10/4/2024 (T. Anthony)

8/21/2024: At TIM, decided to repackage the ISM Parameters into the ISM Packet which caused this Table title to be changed to include the word "Packet" (T. Anthony)

IS200-1770:

Section Number:

30.3.3.10.1.2.2.0-5.0-1

WAS:

Parameter	No. of Bits**	Scale Factor (LSB)	Valid Range***	Units
GNSS ID	4			
WN _{ISM}	13	1		weeks
TOW _{ISM}	6	4	0 to 164	hours
t _{correl}	4		0 to 12	hours
b _{nom}	4		0 to 2	meters
$\gamma_{ m nom}$	4		0 to 2	
R _{sat}	4		1x10 ⁻³ to	/hours
			3.16x10 ⁻¹⁰	
P _{const}	4		1x10 ⁻³ to	
			3.16 x10 ⁻¹⁰	
MFD	4		0.25 to 24	hours
Service Level*	3			
Mask****	63			

* See Table 30-XIb for Service Level Descriptions

** See Figure 30-14a for complete bit allocation in Message Type 40

*** Unless otherwise indicated in this column, valid range is the maximum range attainable with indicated bit allocation and scale factor

**** See Table 30-XIb for Mask bit mapping

Parameter	No. of Bits* <u>*</u>	Scale Factor (LSB)	Valid Range** <u>*</u>	Units
WN _{ISM}	13	1		weeks
TOW _{ISM}	6	4	0 to 164	hours
t _{correl}	4		0 to 12 See text	hours
<u></u> ∎β _{nom}	4	<u>0.1</u>	0 to 2	meters
γnom	4	0.05	0 to 2	dimensionless
R _{sat}	4	$\frac{1 \times 10^3 \text{ to } 3.16 \times 10^{-10} \text{ See text}}{\text{ hours}}$		
<u>MFD_{sat}</u>	<u>4</u>		See text	
PRconst	<u>4</u>		See text	
MFD _{const}	4	0.	25 to 24 See text	hours
Service Level***	3		See text	
GPS PRN Inclusion Mask ****	63		See text	
Reserved For ISM	<u>87</u>		See text	
ISM CRC	<u>32</u>		See text	
* See Figure <u>s</u> 30- <u>19</u> <u>14a</u> for	r complete bi	t allocations in <u>t</u>	he GPS ISM Packet - M	essage Type 40
** Unless otherwise indicate indicated bit allocation and			is the maximum range	attainable with
*** See Table 30-XIb for Ser	vice Level D	escriptions		
**** See Table 30-XIbc for G	PS PRN Inclu	usion Mask bit m	apping	

Redlines:

Parameter	No. of Bits*	Scale Factor (LSB)	Valid Range**	Units
WN _{ISM}	13	1		weeks
TOW _{ISM}	6	4	0 to 164	hours
t _{correl}	4		See text	
β _{nom}	4	0.1		meters
γnom	4	0.05		dimensionless
R _{sat}	4		See text	
MFD _{sat}	4		See text	
R _{const}	4	See text		
MFD _{const}	4	See text		
Service Level***	3	See text		
GPS PRN Inclusion Mask ****	63		See text	
Reserved For ISM	87		See text	
ISM CRC	32		See text	
* See Figures 30-19 for con	nplete bit allo	ocations in the GI	PS ISM Packet	
** Unless otherwise indicate indicated bit allocation ar		÷.	s the maximum rang	ge attainable with
*** See Table 30-XIb for Ser	vice Level D	escriptions		

**** See Table 30-XIc for GPS PRN Inclusion Mask bit mapping

Rationale:

10/25/2024 Per the Govt AWG, this table has been repurposed to only show GPS ISM Packet parameters(T. Anthony) 10/25/2024 Per the Govt AWG, Subpacketer terminology has been removed(T. Anthony)

10/25/2024 CRM #66 Will remove "unsigned" from the Valid Range (T. Anthony)

10/7/2024 CRM #66 WNISM betanom and gammanom are all full range unsigned numbers and designated as "unsigned" since this table has no indicator differentiating signed and unsigned numbers (T. Anthony)

10/7/2024 This table now shows fields in both the ISM Packet and GPS ISD Subpacket per agreement with the FAA SME and other SMEs (T. Anthony)

8/21/2024: At TIM, decided to repackage the ISM Parameters into the ISM Packet which changed most bits and added the last two parameters to this table (T. Anthony)

As part of the Pconst to Rconst Conversion, the table needs adjustment of "Pxxx" to "Rxxx" and "MFDxxx" (T. Anthony) 4/26/2022 Included "PRN Inclusion" into the **** comment so normalize terminology across the table. (T. Anthony) 5/18/2022 Restored the 2nd note to "Unless otherwise indicated in this column, valid range is the maximum range attainable with indicated bit allocation and scale factor" because the replacement note alluded to the existence of RSAM, which we decided to not document in public documents during RFC-444 (T. Anthony)

10/10/2022 Redesignated bnom as β nom. (T. Anthony)

IS:

IS200-1779:

Section Number:

30.3.3.10.1.2.2.1.0-1

WAS:

Bits 43 through 55 of Message Type 40 shall provide the ISM Week Number (WN_{ISM}) applicable to the start of the time of validity for a given ISM data issue. *Object Type*: <blank>

Redlines:

Bits 435 through $\frac{55}{17}$ of Message the Type GPS 40ISM Packet shall provide the ISM Week Number (WN_{ISM}) applicable to the start of the time of validity for a given ISM dataPacket issue(see paragraph 6.2.4). *Object Type*:

<br

IS:

Bits 5 through 17 of the GPS ISM Packet shall provide the ISM Week Number (WN_{ISM}) applicable to the start of the time of validity for a given ISM Packet (see paragraph 6.2.4). Object Type: Requirement

Rationale:

10/25/2024 Per Govt AWG, ISD Subpackets were removed from ISM Message terminology. (T. Anthony) 10/25/2024 CRM #59 adding reference to the general week number definition. (T. Anthony) 8/21/2024 At TIM, decided to repackage the ISM Parameters into the ISM Packet which changed most bits and replaced many occurrences of MT-40 with ISM Packet (T. Anthony)

IS200-1780:

Section Number:

30.3.3.10.1.2.2.1.0-2

WAS:

This parameter describes the time stamp, in terms of weeks, for the ISM parameters. *Object Type*: <blank>

Redlines:

This parameter describes the time stamp, in terms of weeks, for the **ISMISD** parameters. *Object Type*:

<br

IS:

This parameter describes the time stamp, in terms of weeks, for the ISD parameters. *Object Type*: Info-Only

Rationale:

10/15/2024 Set the Object Type for all ISM related paragraphs with blank Object Type. Also, change occurrences of ISM parameters to ISD parameters (T. Anthony)

IS200-1782:

Section Number:

30.3.3.10.1.2.2.2.0-1

WAS:

Bits 56 through 61 of Message Type 40 shall provide the ISM Time of Week (TOW_{ISM}) applicable to the start of the time of validity for a given ISM data issue.

Object Type: <blank>

Redlines:

Bits <u>5618</u> through <u>6123</u> of <u>Messagethe</u> <u>TypeGPS</u> <u>40ISM Packet</u> shall provide the ISM Time of Week (TOW_{ISM}) applicable to the start of the time of validity for a given ISM-<u>data issuePacket</u>. *Object Type*: <u><blank>Requirement</u>

IS:

Bits 18 through 23 of the GPS ISM Packet shall provide the ISM Time of Week (TOW_{ISM}) applicable to the start of the time of validity for a given ISM Packet.

Object Type: Requirement

Rationale:

10/25/2024 Per Govt AWG, ISD Subpackets were removed from ISM Message terminology. (T. Anthony) 8/21/2024 At TIM, decided to repackage the ISM Parameters into the ISM Packet which changed most bits and replaced many occurrences of MT-40 with ISM Packet (T. Anthony)

IS200-1783:

Section Number:

30.3.3.10.1.2.2.2.0-2

WAS:

This parameter describes the time stamp, in terms of hours, for the ISM parameters. *Object Type*:
 <br

Redlines:

This parameter describes the time stamp, in terms of hours, for the <u>ISMISD</u> parameters. *Object Type*: <<u>blank>Info-Only</u>

IS:

This parameter describes the time stamp, in terms of hours, for the ISD parameters.

Object Type: Info-Only

Rationale:

10/15/2024 Set the Object Type for all ISM related paragraphs with blank Object Type. Also, change occurrences of ISM parameters to ISD parameters (T. Anthony)

IS200-1990:

Section Number:

30.3.3.10.1.2.2.2.0-3

WAS:

Users should use the ISM parameters with the most recent WN_{ISM} and TOW_{ISM} time stamp. All time stamps should be in the past.

Object Type: <blank>

Redlines:

Object Type:

<br

IS:

Object Type: Info-Only

Rationale:

10/9/2024 The refactored section 30.3.3.10 needs all Object Types to be non-blank. (T. Anthony)

IS200-1791:

Section Number:

30.3.3.10.1.2.2.3.0-1

WAS:

Bits 62 through 65 of Message Type 40 shall provide the assumed Correlation Time Constant (t_{correl}) value for the ARAIM at the current time for the associated GNSS constellation.

Object Type: <blank>

Redlines:

Bits <u>6224</u> through <u>6527</u> of <u>Messagethe TypeGPS</u> <u>40ISM Packet</u> shall provide the <u>assumed</u> Correlation Time Constant (t_{correl}) value for <u>theuse</u> <u>ARAIMconsistent</u> <u>atwith</u> the <u>currentother</u> <u>timeparameters</u> <u>forin</u> the <u>associated GNSSISM</u> <u>constellationpacket</u>.

Object Type:

IS:

Bits 24 through 27 of the GPS ISM Packet shall provide the Correlation Time Constant (t_{correl}) value for use consistent with the other parameters in the ISM packet.

Object Type: Requirement

Rationale:

10/25/2024: Per Govt AWG, ISD Subpackets were removed from ISM Message terminology. (T. Anthony) CRM #23 10/2/2024 Consistent applicability language has been implemented across the ISM parameter descriptions by one statement in 30.3.3.10.1.1.2 (T. Anthony)

CRM #42 10/2/2024 Drop the noise word "assumed" (T. Anthony)

9/3/2024 Finally changed the bit numbers and changed the enclosing object to ISM Packet. Also, made this a Requirement (T. Anthony)

IS200-1792:

Section Number:

30.3.3.10.1.2.2.3.0-2

WAS:

The four bits are defined as follows: 0000 = 0.25 hours 0001 = 0.33 hours 0010 = 0.50 hours 0011 = 0.67 hours 0100 = 0.83 hours 0101 = 1.00 hour 0110 = 1.17 hours 0111 = 1.33 hours 1000 = 1.50 hours 1001 = 2.10 hours 1010 = 3.00 hours 1011 = 4.20 hours 1100 = 6.00 hours 1101 = 8.50 hours 1110 = 12.00 hours 1111 = RESERVED*Object Type*: <blank>

Redlines:

The four bits are defined as follows: 0000 = 0.25 hours 0001 = 0.33 hours 0010 = 0.50 hours 0011 = 0.67 hours 0100 = 0.83 hours 0101 = 1.00 hour 0110 = 1.17 hours 0111 = 1.33 hours 1000 = 1.50 hours 1001 = 2.10 hours 1010 = 3.00 hours 1011 = 4.20 hours 1100 = 6.00 hours 1101 = 8.50 hours 1110 = 12.00 hours 1111 = **RESERVED**Reserved *Object Type*:

<br

IS:

The four bits are defined as follows: 0000 = 0.25 hours

0000 = 0.25 hours
0001 = 0.33 hours
0010 = 0.50 hours
0011 = 0.67 hours
0100 = 0.83 hours
0101 = 1.00 hour
0110 = 1.17 hours
0111 = 1.33 hours
1000 = 1.50 hours
1001 = 2.10 hours
1010 = 3.00 hours
1011 = 4.20 hours
1100 = 6.00 hours
1101 = 8.50 hours
1110 = 12.00 hours
1111 = Reserved
Object Type: Info-Only

Rationale:

10/15/2024 Set the Object Type for all ISM related paragraphs with blank Object Type. (T. Anthony) 10/08/2024 CRM #69 Change RESERVED to mixed case (T. Anthony)

IS200-1802:

Section Number:

30.3.3.10.1.2.2.4

WAS:

Object Heading 30.3.3.10.1.2.2.4 Additive Term for Nominal Pseudorange Error Bias

Redlines:

Object Heading 30.3.3.10.1.2.2.4 IAURA-Independent Additive Term for Nominal Pseudorange Error Bias

IS:

Object Heading 30.3.3.10.1.2.2.4 IAURA-Independent Additive Term for Nominal Pseudorange Error Bias

Rationale:

10/10/2022 Clarifies how what is now called β nom and γ nom is related to bnom. (T. Anthony)

IS200-1803:

Section Number:

30.3.3.10.1.2.2.4.0-1

WAS:

Bits 66 through 69 of Message Type 40 shall provide the assumed Additive Term (b_{nom}) value for ARAIM at the current time for the associated GNSS constellation.

Object Type: <blank>

Redlines:

Bits 6628 through 6931 of Messagethe TypeGPS 40ISM Packet shall provide the assumedIAURA-Independent Additive Term ($b_{nom}\beta_{nom}$) value for ARAIM use at consistent with the current other time parameters for in the associated ISM GNSS packet. constellation The β_{nom} bounds additive biases in the instantaneous URE that do not scale with IAURA, which is defined in section 30.3.3.1.1. *Object Type*:

<br

IS:

Bits 28 through 31 of the GPS ISM Packet shall provide the IAURA-Independent Additive Term (β_{nom}) value for use consistent with the other parameters in the ISM packet. The β_{nom} bounds additive biases in the instantaneous URE that do not scale with IAURA, which is defined in section 30.3.3.1.1.

Object Type: Requirement

Rationale:

10/25/2024: Per Govt AWG, ISD Subpackets were removed from ISM Message terminology. (T. Anthony) CRM #23 10/2/2024 Consistent applicability language has been implemented across the ISM parameter descriptions by one statement in 30.3.3.10.1.1.2 (T. Anthony) CRM #43 10/2/2024 Drop the noise word "assumed" (T. Anthony)

8/21/2024: At TIM, decided to repackage the ISM Parameters into the ISM Packet which changed most bits and replaced many occurrences of MT-40 with ISM Packet (T. Anthony)

10/10/2022 Clarifies how what is now called β nom and γ nom is related to bnom. (T. Anthony)

10/10/2022 Redesignated bnom as β nom. (T. Anthony)

IS200-1804:

Section Number:

30.3.3.10.1.2.2.4.0-2

WAS:

The four bits are defined as follows: 0000 = 0.00 meters 0001 = 0.13 meters 0010 = 0.25 meters 0011 = 0.38 meters 0100 = 0.50 meters 0101 = 0.63 meters 0110 = 0.75 meters 0111 = 0.88 meters 1000 = 1.00 meter 1001 = 1.13 meters 1010 = 1.25 meters 1011 = 1.38 meters 1100 = 1.50 meters 1101 = 1.63 meters 1110 = 1.75 meters 1111 = 2.00 meters

Redlines:

The four bits are defined as follows: 0000 = 0.00 meters 0001 = 0.13 meters 0010 = 0.25 meters 0011 = 0.38 meters 0100 = 0.50 meters 0101 = 0.63 meters 0110 = 0.75 meters 0111 = 0.88 meters 1000 = 1.00 meter 1001 = 1.13 meters 1010 = 1.25 meters 1011 = 1.38 meters 1100 = 1.50 meters 1101 = 1.63 meters 1110 = 1.75 meters

1111 = 2.00 meters

IS:

<DELETED OBJECT>

Rationale:

8/21/2024: At TIM, decided this parameter was linear and no longer needed a list of values (T. Anthony)

IS200-1806:

Section Number:

30.3.3.10.1.2.2.5.0-1

WAS:

Bits 70 through 73 of Message Type 40 shall provide the assumed Scalar Term (γ_{nom})value for ARAIM at the current time for the associated GNSS constellation.

Object Type: <blank>

Redlines:

Bits 7032 through 7335 of Messagethe TypeGPS 40ISM Packet shall provide the assumed Scalar Term ($\tau_{nom}\gamma_{nom}$) value for ARAIMuse at consistent with the current other timeparameters for in the associated ISM GNSS packet. constellation The γ nom bounds normalized additive biases in the instantaneous URE that scale with IAURA, which is defined in section 30.3.3.1.1.

Object Type:

<br

IS:

Bits 32 through 35 of the GPS ISM Packet shall provide the Scalar Term (γ_{nom}) value for use consistent with the other parameters in the ISM packet. The γ_{nom} bounds normalized additive biases in the instantaneous URE that scale with IAURA, which is defined in section 30.3.3.1.1.

Object Type: Requirement

Rationale:

10/25/2024: Per Govt AWG, ISD Subpackets were removed from ISM Message terminology. (T. Anthony)

10/9/2024 CRM #71 Scalar Term doesn't have to be used twice inside this paragraph. (T. Anthony)

CRM #23 10/2/2024 Consistent applicability language has been implemented across the ISM parameter descriptions by one statement in 30.3.3.10.1.1.2 (T. Anthony)

CRM #44 10/2/2024 Drop the noise word "assumed" (T. Anthony)

8/21/2024: At TIM, decided to repackage the ISM Parameters into the ISM Packet which changed most bits and replaced many occurrences of MT-40 with ISM Packet (T. Anthony)

10/10/2022 Clarifies how what is now called β nom and γ nom is related to bnom. (T. Anthony)

IS200-1807:

Section Number:

30.3.3.10.1.2.2.5.0-2

WAS:

The four bits are defined as follows: 0000 = 0.00 0001 = 0.13 0010 = 0.250011 = 0.38

- 0100 = 0.500101 = 0.630110 = 0.75
- 0111 = 0.881000 = 1.001001 = 1.13
- 1010 = 1.251011 = 1.381100 = 1.501101 = 1.63
- 11101 = 1.051110 = 1.75
- 1111 = 2.00

Redlines:

The four bits are defined as follows: 0000 = 0.00 0001 = 0.13 0010 = 0.25 0011 = 0.38 0100 = 0.50 0101 = 0.63 0110 = 0.75 0111 = 0.88 1000 = 1.00 1001 = 1.13 1010 = 1.251011 = 1.38

 $\frac{1100 = 1.50}{1101 = 1.63}$ $\frac{1110 = 1.75}{1111 = 2.00}$

IS:

<DELETED OBJECT>

Rationale:

8/21/2024 Since this field is linear, a list of values is no longer needed (T. Anthony)

IS200-1797:

Section Number:

30.3.3.10.1.2.2.6.0-1

WAS:

Bits 74 through 77 of Message Type 40 shall provide the assumed Satellite Fault Rate (R_{sat}) value for ARAIM at the current time for the associated GNSS constellation.

Object Type: <blank>

Redlines:

Bits 74<u>36</u> through 77<u>39</u> of Messagethe TypeGPS 40<u>ISM Packet</u> shall provide the assumed Satellite Fault Rate (Rsat) value for ARAIMuse atconsistent with the current other time parameters for in the associated ISM GNSS packet. constellation_

<u>R_{sat} is the onset rate at which the instantaneous URE of any given satellite exceeds 4.42 times the IAURA</u>. *Object Type*: <<u>blank</u>><u>Requirement</u>

IS:

Bits 36 through 39 of the GPS ISM Packet shall provide the Satellite Fault Rate (R_{sat}) value for use consistent with the other parameters in the ISM packet.

R_{sat} is the onset rate at which the instantaneous URE of any given satellite exceeds 4.42 times the IAURA. *Object Type*: Requirement

Rationale:

10/25/2024: Per Govt AWG, ISD Subpackets were removed from ISM Message terminology. (T. Anthony)

10/9/2024 CRM #72 Add back in the Rsat definition that was added with RFC-495. (T. Anthony)

CRM #23 10/2/2024 Consistent applicability language has been implemented across the ISM parameter descriptions by one statement in 30.3.3.10.1.1.2 (T. Anthony)

CRM #45 10/2/2024 Drop the noise word "assumed" (T. Anthony)

9/6/2024 At TIM, decided to repackage the ISM Parameters into the ISM Packet which changed most bits and replaced many occurrences of MT-40 with ISM Packet (T. Anthony)

IS200-1798:

Section Number:

30.3.3.10.1.2.2.6.0-2

WAS:

The four bits are defined as follows: $0000 = 3.16 \times 10^{-3}$ /hours $0001 = 1 \ge 10^{-3}$ /hours $0010 = 3.16 \text{ x } 10^{-4}$ /hours $0011 = 1 \times 10^{-4}$ /hours $0100 = 3.16 \times 10^{-5}$ /hours $0101 = 1 \times 10^{-5}$ /hours $0110 = 3.16 \text{ x } 10^{-6}$ /hours $0111 = 1 \times 10^{-6}$ /hours $1000 = 3.16 \times 10^{-7}$ /hours $1001 = 1 \ge 10^{-7}$ /hours $1010 = 3.16 \text{ x } 10^{-8}$ /hours $1011 = 1 \ge 10^{-8}$ /hours $1100 = 3.16 \times 10^{-9}$ /hours $1101 = 1 \times 10^{-9}$ /hours $1110 = 3.16 \text{ x } 10^{-10}$ /hours 1111 = RESERVED

Object Type: <blank>

Redlines:

The four bits are defined as follows: $0000 = \frac{3.16 \times 10.3}{\text{hours}}$ $0001 = 1 \times 10-38$ /hourshour $00100001 = 3.16 \times 10-48$ /hourshour $00110010 = 1 \times 10-47 / hourshour$ $01000011 = 3.16 \times 10-57$ /hourshour $01010100 = 1 \times 10-56$ /hourshour $01100101 = 3.16 \times 10-6$ /hourshour $01110110 = 1 \times 10-65$ /hourshour 10000111 = 3.16 x 10-75 /hourshour * $\frac{10011000}{1000} = 1 \times 10-74 / \frac{hourshour *}{1001}$ $\frac{10101001}{1001} = \frac{3.16}{\text{ *Reserved}}$ 1010 10-8 = /hoursReserved $1011 = \frac{1 \times 10.8}{\text{/hoursReserved}}$ $1100 = \frac{3.16}{Reserved}$ 1101 $\mathbf{x} = \frac{10-9}{10}$ Reserved 1110 /hours= Reserved $\frac{1101}{1111} = 1$ Reserved

* *Values 10-9inconsistent /hours 1110with =GPS 3.16performance *commitments 10-10are /hours 1111included =to RESERVED support Service Level 4 operations Object Type:

blank>Info-Only

IS:

The four bits are defined as follows: $0000 = 1 \times 10^{-8}$ /hour

 $0000 = 1 \times 10^{-7}$ /hour $0001 = 3.16 \times 10^{-8}$ /hour $0010 = 1 \times 10^{-7}$ /hour $0011 = 3.16 \times 10^{-7}$ /hour $0101 = 3.16 \times 10^{-6}$ /hour $0110 = 1 \times 10^{-6}$ /hour $0111 = 3.16 \times 10^{-5}$ /hour $0111 = 3.16 \times 10^{-5}$ /hour * $1000 = 1 \times 10^{-4}$ /hour * 1001 = Reserved 1010 = Reserved 1010 = Reserved 1101 = Reserved

1111 = Reserved

* Values inconsistent with GPS performance commitments are included to support Service Level 4 operations *Object Type*: Info-Only

Rationale:

10/08/2024 CRM #73 Change RESERVED to mixed case (T. Anthony)

At the 2023 PICWG Special Topic, it was decided to support values beyond GPS performance commitments (T. Anthony) 2/27/2023: It was decided at TIM #1 that the very smallest values we would ever see would be compatible with 1 x 10-8 instead of 1 x 10-7.

At TIM #1 it was decided the values would be better ordered with the smallest at the top instead of reversed and in the middle of the lexicon. (T. Anthony)

IS200-2126:

Insertion after object IS200-1796

Section Number:

30.3.3.10.1.2.2.7

WAS:

<INSERTED OBJECT>

Redlines:

Object Heading 30.3.3.10.1.2.2.7 Mean Duration of a Satellite Fault *Object Type*: Header

IS:

Object Heading 30.3.3.10.1.2.2.7 Mean Duration of a Satellite Fault *Object Type*: Header

Rationale:

As part of the Pconst to Rconst Conversion, the message format has added MFDsat. (T. Anthony) 4/26/2022 Expanded MFD to mean duration of a xxx fault. (T. Anthony)

IS200-2127:

Insertion below object IS200-2126

Section Number:

30.3.3.10.1.2.2.7.0-1

WAS:

<INSERTED OBJECT>

Redlines:

Bits 40 through 43 of the GPS ISM Packet shall provide the mean duration of a satellite fault (MFD_{sat}) value for use consistent with the other parameters in the ISM packet.

MFD_{sat} is the mean duration the instantaneous URE of any given satellite exceeds 4.42 times the IAURA without a timely notification issued to the user.

Object Type: Requirement

IS:

Bits 40 through 43 of the GPS ISM Packet shall provide the mean duration of a satellite fault (MFD_{sat}) value for use consistent with the other parameters in the ISM packet.

MFD_{sat} is the mean duration the instantaneous URE of any given satellite exceeds 4.42 times the IAURA without a timely notification issued to the user.

Object Type: Requirement

Rationale:

10/25/2024 Per Govt AWG, ISD Subpackets were removed from ISM Message terminology. (T. Anthony) CRM #23 10/2/2024 Consistent applicability language has been implemented across the ISM parameter descriptions by one statement in 30.3.3.10.1.1.2 (T. Anthony)

CRM #46 10/2/2024 Drop the noise word "assumed" (T. Anthony)

9/3/2024 Finally changed the bits and the enclosing object to "ISM Packet". (T. Anthony)

As part of the Pconst to Rconst Conversion, the message format MFDsat has been added. (T. Anthony)

04/26/2022 Expanded MFD to mean duration of a xxx fault. (T. Anthony)

10/10/2022 Reworded to indicate the particular GNSS constellation is identified by the GNSS ID. (T. Anthony)

10/10/2022 Added definition for MFDsat to help clarify the definition of the parameter as similar parameter clarifications had been requested. (T. Anthony)

10/31/2022 Post P-ICWG: removed the parenthetical expression about enhanced level of integrity assurance. (T. Anthony)

IS200-2128:

Insertion after object IS200-2127

Section Number:

30.3.3.10.1.2.2.7.0-2

WAS:

<INSERTED OBJECT>

Redlines:

The four bits are defined as follows: 0000 = 0.25 hour 0001 = 0.5 hour 0010 = 1.0 hour 0011 = 2.0 hours * 0100 = 4.0 hours * 0101 = 6.0 hours * 0110 = 8.0 hours * 0111 = Reserved1000 = Reserved1001 = Reserved1010 = Reserved1011 = Reserved1100 = Reserved1101 = Reserved1110 = Reserved1111 = Reserved

<u>* Values inconsistent with GPS performance commitments are included to support Service Level 4 operations.</u> *Object Type*: <u>Info-Only</u>

IS:

The four bits are defined as follows:

- 0000 = 0.25 hour 0001 = 0.5 hour 0010 = 1.0 hour 0011 = 2.0 hours * 0100 = 4.0 hours * 0101 = 6.0 hours * 0110 = 8.0 hours * 0111 = Reserved 1000 = Reserved 1001 = Reserved 1010 = Reserved 1011 = Reserved 1100 = Reserved 1100 = Reserved 1101 = Reserved 1101 = Reserved 1110 = Reserved 1110 = Reserved 1110 = Reserved
- 1111 = Reserved

* Values inconsistent with GPS performance commitments are included to support Service Level 4 operations. *Object Type*: Info-Only

Rationale:

10/08/2024 CRM #75 Change RESERVED to mixed case (T. Anthony)

At the 2023 PICWG Special Topic, it was confirmed this list of values would double until 2 hour intervals were reached (T. Anthony)

As part of the Pconst to Rconst Conversion, the message format has been modified to accommodate MFDsat. (T. Anthony)

This lexicon is influenced by three factors

1. A contingency upload will rarely be shorter than 15 minutes, and

2. Six hours is the maximum fault length permitted by the performance standards, which is reasonably well represented by 5.7 hours

3. Rather than advancing lexicon values by doubling, as we initially chose in January 2023, we decided to pick SQRT(2) to get a more fine grained reading (T. Anthony)

IS200-1787:

Section Number:

30.3.3.10.1.2.2.8

WAS:

Object Heading 30.3.3.10.1.2.2.8 Constellation Fault Probability

Redlines:

Object Heading 30.3.3.10.1.2.2.8 Constellation Fault ProbabilityRate

IS:

Object Heading 30.3.3.10.1.2.2.8 Constellation Fault Rate

Rationale:

As part of the Pconst to Rconst Conversion, the message probabilities have changed to rates. (T. Anthony)

IS200-1788:

Section Number:

30.3.3.10.1.2.2.8.0-1

WAS:

Bits 78 through 81 of Message Type 40 shall provide the assumed Constellation Fault Probability (P_{const}) value for ARAIM at the current time for the associated GNSS constellation. *Object Type*:
 <br

Redlines:

Bits <u>7844</u> through <u>8147</u> of <u>Messagethe</u> <u>TypeGPS</u> <u>40ISM</u> <u>Packet</u> shall provide the <u>assumed</u> <u>Constellation</u> <u>constellation</u> <u>Faultfault</u> <u>Probabilityrate</u> ($P_{const}R_{const}$) value for <u>ARAIMuse</u> <u>atconsistent with</u> the <u>currentother</u> <u>timeparameters</u> <u>forin</u> the <u>associatedISM</u> <u>GNSS</u> <u>packet</u>.

 $\underline{R_{const}}$ is constellation the onset rate at which the instantaneous URE of two or more satellites exceed, due to a common cause, 4.42 times the IAURA.

Object Type:

IS:

Bits 44 through 47 of the GPS ISM Packet shall provide the constellation fault rate (R_{const}) value for use consistent with the other parameters in the ISM packet.

 R_{const} is the onset rate at which the instantaneous URE of two or more satellites exceed, due to a common cause, 4.42 times the IAURA.

Object Type: Requirement

Rationale:

10/25/2024: Per Govt AWG, ISD Subpackets were removed from ISM Message terminology. (T. Anthony) CRM #24 10/2/2024 Consistent applicability language has been implemented across the ISM parameter descriptions by one statement in 30.3.3.10.1.1.2 (T. Anthony)

CRM #47 10/2/2024 Drop the noise word "assumed" (T. Anthony)

9/5/2024 Had forgotten to adjust the bits and change the enclosing object to ISM Packet. (T. Anthony)

As part of Pconst to Rconst Conversion, the message format has changed and probabilities have changed to rates. (T. Anthony)

10/10/2022 Added definition for Rconst to help clarify the definition of the parameter as requested. (T. Anthony) 10/31/2022 Post P-ICWG: removed the parenthetical expression about enhanced level of integrity assurance. (T. Anthony)

IS200-1789:

Section Number:

30.3.3.10.1.2.2.8.0-2

WAS:

The four bits are defined as follows: $0000 = 3.16 \times 10^{-3}$ $0001 = 1 \times 10^{-3}$ $0010 = 3.16 \times 10^{-4}$ $0011 = 1 \ge 10^{-4}$ $0100 = 3.16 \times 10^{-5}$ $0101 = 1 \ge 10^{-5}$ $0110 = 3.16 \times 10^{-6}$ $0111 = 1 \ge 10^{-6}$ $1000 = 3.16 \times 10^{-7}$ $1001 = 1 \ge 10^{-7}$ $1010 = 3.16 \times 10^{-8}$ $1011 = 1 \ge 10^{-8}$ $1100 = 3.16 \times 10^{-9}$ $1101 = 1 \ge 10^{-9}$ $1110 = 3.16 \times 10^{-10}$ 1111 = RESERVED

Object Type: <blank>

Redlines:

The four bits are defined as follows: $0000 = 3.16 \times 10^{-3} \frac{10}{hour}$ $0001 = 1.00 \times 10^{-39}$ /hour 0010 = 3.16 x 10-49 /hour 0011 = 1.00 x 10-48 /hour 0100 = 3.16 x 10-58 /hour * 0101 = 1.00 x 10-57 /hour * $0110 = 3.16 \times 10^{-67}$ /hour * 0111 = 1.00 x 10-6 /hour * 1000 = 3.16 x 10-76 /hour * $1001 = \frac{1 \times 10}{7 \text{Reserved}}$ $1010 = \frac{3.16 \text{ x}}{10.8 \text{ Reserved}}$ $1011 = \frac{1 \times 10 - 8}{10 - 8}$ Reserved $1100 = \frac{3.16 \text{ x}}{10.9 \text{Reserved}}$ $1101 = \frac{1 \times 10.9 \text{Reserved}}{1000 \text{Reserved}}$ $1110 = \frac{3.16 \times 10.10}{100}$ Reserved 1111 = **RESERVED**Reserved

* Values inconsistent with GPS performance commitments are included to support Service Level 4 operations. *Object Type*: <<u>blank</u>><u>Info-Only</u>

IS:

The four bits are defined as follows: 216×10^{-10} /b cure

- $0000 = 3.16 \times 10^{-10}$ /hour $0001 = 1.00 \times 10^{-9}$ /hour $0010 = 3.16 \times 10^{-9}$ /hour $0011 = 1.00 \times 10^{-8}$ /hour $0100 = 3.16 \times 10^{-8}$ /hour * $0101 = 1.00 \times 10^{-7}$ /hour * $0110 = 3.16 \times 10^{-7}$ /hour * $0111 = 1.00 \times 10^{-6}$ /hour * $1000 = 3.16 \times 10^{-6}$ /hour * 1001 = Reserved 1010 = Reserved 1011 = Reserved 1101 = Reserved
- 1111 = Reserved

* Values inconsistent with GPS performance commitments are included to support Service Level 4 operations. *Object Type*: Info-Only

Rationale:

10/08/2024 CRM #77 Change RESERVED to mixed case (T. Anthony)

04/05/2023 Added "*" for "0100" entry because it is larger than the GPS commitment. (T. Anthony) In January 2023 the Aerospace and FAA stakeholders agreed the very smallest values we would ever see would be compatible with 3.16 x 10-10 instead of 3.1.6 x 10-11.

It was decided the values would be better ordered with the smallest at the top instead of reversed and in the middle of the lexicon.

IS200-1799:

Section Number:

30.3.3.10.1.2.2.9

WAS:

Object Heading 30.3.3.10.1.2.2.9 Mean Fault Duration

Redlines:

Object Heading 30.3.3.10.1.2.2.9 Mean Fault Duration of a Constellation Fault

IS:

Object Heading 30.3.3.10.1.2.2.9 Mean Duration of a Constellation Fault

Rationale:

As part of the Pconst to Rconst Conversion, the message format now has an MFD designated for the constellation. (T. Anthony)

4/26/2022 Expanded MFD to mean duration of a xxx fault. (T. Anthony)

IS200-1800:

Section Number:

30.3.3.10.1.2.2.9.0-1

WAS:

Bits 82 through 85 of Message Type 40 shall provide the assumed Mean Fault Duration (MFD) value for ARAIM at the current time for the associated GNSS constellation.

Object Type: <blank>

Redlines:

Bits <u>8248</u> through <u>8551</u> of <u>Messagethe TypeGPS</u> <u>40ISM Packet</u> shall provide the <u>assumed mean Meanduration Fault of</u> <u>Durationa constellation fault</u> (<u>MFDMFD_{const}</u>) value for <u>ARAIM</u><u>use</u> <u>atconsistent with</u> the <u>current other</u> <u>time</u><u>parameters</u> <u>forin</u> the <u>associatedISM</u> <u>GNSS</u><u>packet</u>.

<u>MFD_{const} is constellation</u>the mean duration the instantaneous URE of two or more satellites exceed, due to a common cause, 4.42 times the IAURA without a timely notification issued to the user.

Object Type:

IS:

Bits 48 through 51 of the GPS ISM Packet shall provide the mean duration of a constellation fault (MFD_{const}) value for use consistent with the other parameters in the ISM packet.

 MFD_{const} is the mean duration the instantaneous URE of two or more satellites exceed, due to a common cause, 4.42 times the IAURA without a timely notification issued to the user.

Object Type: Requirement

Rationale:

10/25/2024: Per Govt AWG, ISD Subpackets were removed from ISM Message terminology. (T. Anthony)

CRM #24 10/2/2024 Consistent applicability language has been implemented across the ISM parameter descriptions by one statement in 30.3.3.10.1.1.2 (T. Anthony)

CRM #48 10/2/2024 Drop the noise word "assumed" (T. Anthony)

8/21/2024: At TIM, decided to repackage the ISM Parameters into the ISM Packet which changed most bits and replaced many occurrences of MT-40 with ISM Packet (T. Anthony)

As part of the Pconst to Rconst Conversion, the message format has changed. (T. Anthony)

10/10/2022 Added definition for MFDconst to help clarify the definition of the parameter as requested (T. Anthony) 10/31/2022 Post P-ICWG: removed the parenthetical expression about enhanced level of integrity assurance. (T. Anthony)

IS200-1801:

Section Number:

30.3.3.10.1.2.2.9.0-2

WAS:

The four bits are defined as follows: 0000 = 0.25 hours 0001 = 0.33 hours 0010 = 0.50 hours 0011 = 0.67 hours 0100 = 0.83 hours 0101 = 1 hour 0110 = 1.25 hours 0111 = 1.50 hours 1000 = 1.75 hours 1001 = 2 hours 1010 = 3 hours 1011 = 4 hours 1100 = 7 hours 1101 = 10 hours 1110 = 17 hours

1111 = 24 hours

Object Type: <blank>

Redlines:

The four bits are defined as follows: 0000 = 0.25 hourshour 0001 = 0.335 hourshour 0010 = 01.500 hourshour $0011 = \frac{02.670}{1000}$ hours * 0100 = 04.830 hours * $0101 = \frac{16.0 \text{ hourhours }}{100 \text{ hourhours }}$ $0110 = \frac{18.250}{100}$ hours * $0111 = \frac{1.50 \text{ hours}}{1.50 \text{ hours}}$ $1000 = \frac{1.75}{1000}$ hours Reserved 1001 = 2 hours Reserved 1010 = 3 hours Reserved 1011 = 4 hours Reserved 1100 = 7 hours Reserved $1101 = \frac{10 \text{ hours}}{100 \text{ Reserved}}$ 1110 = 17 hours Reserved 1111 = 24 hours Reserved

* Values inconsistent with GPS performance commitments are included to support Service Level 4 operations. *Object Type*: <<u>blank</u>><u>Info-Only</u>

IS:

The four bits are defined as follows:

0000 = 0.25 hour 0001 = 0.5 hour 0010 = 1.0 hour 0011 = 2.0 hours * 0100 = 4.0 hours * 0101 = 6.0 hours * 0110 = 8.0 hours * 0111 = Reserved1000 = Reserved1001 = Reserved1010 = Reserved1011 = Reserved1100 = Reserved1101 = Reserved1110 = Reserved1111 = Reserved

* Values inconsistent with GPS performance commitments are included to support Service Level 4 operations. *Object Type*: Info-Only

Rationale:

10/08/2024 CRM #79 Change RESERVED to mixed case (T. Anthony)

At the 2023 PICWG Special Topic, it was confirmed this list of values would double until 2 hour intervals were reached (the same as MFDsat) (T. Anthony)

IS200-1785:

Section Number:

30.3.3.10.1.2.2.10.0-1

WAS:

Bits 86 through 88 of Message Type 40 shall provide the Service Level, as described in Table 30-XIb, applicable to a given page of the ISM data issue.

Object Type: <blank>

Redlines:

Bits <u>8652</u> through <u>8854</u> of <u>Messagethe</u> <u>TypeGPS</u> <u>40ISM</u> <u>Packet</u> shall provide the Service Level, as described in Table 30-XIb, <u>applicable</u> for touse aconsistent given with page the of other parameters in the ISM-<u>data issuepacket</u>. *Object Type*: <u>
vblank>Requirement</u>

IS:

Bits 52 through 54 of the GPS ISM Packet shall provide the Service Level, as described in Table 30-XIb, for use consistent with the other parameters in the ISM packet.

Object Type: Requirement

Rationale:

10/25/2024: Per Govt AWG, ISD Subpackets were removed from ISM Message terminology. (T. Anthony) CRM #23 10/2/2024 Consistent applicability language has been implemented across the ISM parameter descriptions by one statement in 30.3.3.10.1.1.2 (T. Anthony)

8/21/2024: At TIM, decided to repackage the ISM Parameters into the ISM Packet which changed most bits and replaced many occurrences of MT-40 with ISM Packet (T. Anthony)

5/19/2023: Refining the end of the sentence to "applicable to a given ISM message." (T. Anthony)

IS200-1786:

Section Number:

30.3.3.10.1.2.2.10.0-2

WAS:

Three bits are allocated to the four identified service levels as follows: 000 = Level 1 001 = Level 2 010 = Level 3 011 = Level 4 100 to 111 = Reserved for future use *Object Type*: <blank>

Redlines:

Three bits are allocated to the four identified service levels as follows: 000 = Level 1 001 = Level 2 010 = Level 3 011 = Level 4 100 = Level 5 101 to 111 = Reserved for future use*Object Type*:
 blank>Info-Only

IS:

Three bits are allocated to the four identified service levels as follows: 000 = Level 1 001 = Level 2 010 = Level 3 011 = Level 4 100 = Level 5 101 to 111 = Reserved for future use *Object Type*: Info-Only **Patiende**

Rationale:

10/15/2024 CRM #84 At Govt AWG, agreed add Service Level 5. (T. Anthony)

IS200-1774:

Section Number:

30.3.3.10.1.2.2.10.0-4

WAS:

Service Level	vice Level Severity Description	
Level 1	No Data Available	Service Level indicates that users may resort to the Performance Values for integrity solutions instead of this ISM. Users should not use this ISM
Level 2	Non-Safety of Life Use	Service Level indicates that users may only use these parameters for non-safety of life (i.e., uncertified ARAIM) applications.
Level 3	Safety of Life Use (Horizontal)	Service Level indicates that the user should only use these parameters for the applications requiring integrity less than or equivalent to H-ARAIM solutions.
Level 4	Safety of Life Use (Vertical)	Service Level indicates that the user should only use these parameters for the applications requiring integrity less than or equivalent to V-ARAIM solutions.

Redlines:

Service			
Level	Severity	Description	Notes/Applicability
		Service Level indicates that users may	Any ISD parameter received for the
		resort to the Performance Values for	associated GNSS ID with an effectivity time
	No Data	integrity solutions instead of this ISM.	stamp earlier than the Service Level 1
Level 1	Available	Users should not use this ISM	effectivity time stamp (WN _{ISM} and TOW _{ISM})
	Available	Broadcast ISD values are invalid.	is invalid. The Service Level 1 applies to
		Applicable performance commitments	ISD parameters for all other Service Levels
		<u>remain valid</u>	
		Service Level indicates that users may only	
Level 2	Non-Safety of	use these These parameters are for non-	
	Life Use	safety of life (i.e., uncertified ARAIM)	
		applications	
		Service Level indicates that the user should	ISD parameters for GPS for Service Level 3
Level 3	Safety of Life Use	only use these <u>These</u> parameters <u>are</u> for the	are valid for use with elevation angles greater
Levers	(Horizontal)	applications requiring integrity less than or	than or equal to 2 degrees
		equivalent to H-ARAIM solutions	
		Service Level indicates that the user should	ISD parameters for GPS for Service Level 4
Level 4	Safety of Life Use	only use these <u>These</u> parameters <u>are</u> for the	are valid for use with elevation angles greater
Lever	(Vertical)	applications requiring integrity less than or	than or equal to 2 degrees
		equivalent to V-ARAIM solutions	
		These parameters are for applications	
		requiring integrity less than or equivalent to	
Level 5	(Horizontal and	H-ARAIM and V-ARAIM solutions.	
	<u>Vertical</u>)	These parameters apply to both Service	
		Level 3 and Service Level 4	

Service			
Level	Severity	Description	Notes/Applicability
Level 1	No Data Available	Broadcast ISD parameter values are invalid. Applicable performance commitments remain valid	Any ISD parameter received for the associated GNSS ID with an effectivity time stamp earlier than the Service Level 1 effectivity time stamp (WN _{ISM} and TOW _{ISM}) is invalid. The Service Level 1 applies to ISD parameters for all other Service Levels
Level 2	Non-Safety of Life Use	These parameters are for non-safety of life (i.e., uncertified ARAIM) applications	
Level 3	Safety of Life Use (Horizontal)	These parameters are for applications requiring integrity less than or equivalent to H-ARAIM solutions	ISD parameters for GPS for Service Level 3 are valid for use with elevation angles greater than or equal to 2 degrees
Level 4	Safety of Life Use (Vertical)	These parameters are for applications requiring integrity less than or equivalent to V-ARAIM solutions	ISD parameters for GPS for Service Level 4 are valid for use with elevation angles greater than or equal to 2 degrees
Level 5	Safety of Life Use (Horizontal and Vertical)	These parameters are for applications requiring integrity less than or equivalent to H-ARAIM and V-ARAIM solutions. These parameters apply to both Service Level 3 and Service Level 4	

Rationale:

10/25/2024 CRM #84 At Govt AWG, agreed to wording differences but added Service Level 5 (T. Anthony) 10/9/2024 CRM #80 Requested to change GNSS ID to GPS, but modifications went the other way to make this table applicable to any GNSS that may find it useful. Also, change references to ISM parameters to ISD parameters. (T. Anthony)

10/29/2023 Per the Public ICWG Special Topic, the Level 4 associated elevation angle was confirmed to be 2 degrees and extensive wording refinement was done which did not change engineering intent. (T. Anthony) Added Note/Applicability column to clarify Service Level 1 and to indicate applicability for Levels 3 and 4. (T. Anthony)

IS200-1793:

Section Number:

30.3.3.10.1.2.2.11

WAS:

Object Heading 30.3.3.10.1.2.2.11 Satellite Mask

Redlines:

Object Heading 30.3.3.10.1.2.2.11 SatelliteGPS PRN Inclusion Mask

IS:

Object Heading 30.3.3.10.1.2.2.11 GPS PRN Inclusion Mask

Rationale:

10/25/2024 CRM #55 While discussing the bit numbers took in comment to change the field name to GPS PRN Inclusion Mask. (T. Anthony)

As part of the Pconst to Rconst Conversion, this field has a more descriptive name. (T. Anthony)

IS200-1794:

Section Number:

30.3.3.10.1.2.2.11.0-1

WAS:

Bits 89 through 151 of Message Type 40 shall provide the PRN inclusion mask. Refer to Table 30-XIc for complete GNSS PRN mapping.

Object Type: <blank>

Redlines:

Bits <u>8955</u> through <u>151117</u> of <u>Messagethe TypeGPS</u> <u>40ISM Packet</u> shall provide the <u>GPS</u> PRN <u>inclusionInclusion</u> <u>maskMask</u>. Refer to Table 30-XIc for complete <u>GNSSGPS</u> PRN <u>mappingInclusion Mask Mapping</u>. *Object Type*: <u><blank></u>Requirement

IS:

Bits 55 through 117 of the GPS ISM Packet shall provide the GPS PRN Inclusion Mask. Refer to Table 30-XIc for complete GPS PRN Inclusion Mask Mapping.

Object Type: Requirement

Rationale:

10/25/2024: Per Govt AWG, ISD Subpackets were removed from ISM Message terminology. (T. Anthony) 10/25/2024 CRM #55 While discussing the bit numbers took in comment to change the field name to GPS PRN Inclusion Mask. (T. Anthony) 9/17/2024 Dropped "GNSS" From the PRN Inclusion Mask because it appears only GPS is going to be represented. (T

9/17/2024 Dropped "GNSS" From the PRN Inclusion Mask because it appears only GPS is going to be represented. (T. Anthony)

9/5/2024 Needed to update the table name and change the Object Type to Requirement (T. Anthony)

8/21/2024: At TIM, decided to repackage the ISM Parameters into the ISM Packet which changed most bits and replaced many occurrences of MT-40 with ISM Packet (T. Anthony)

4/26/2022 As part of the Conversion from Pconst to Rconst, the PRN Inclusion Mask field is shifted right 4 bits. (T. Anthony)

IS200-1795:

Section Number:

30.3.3.10.1.2.2.11.0-2

WAS:

The applicability of each PRN is indicated by:

0 = Information in the current ISM does not apply to this PRN

1 = Information in the current ISM does apply to this PRN

Object Type: <blank>

Redlines:

The applicability of each PRN is shall be indicated by:

 $0 = \text{Information in } \frac{\text{the this current}GPS}{\text{COMPACKET}}$ ISM Packet does not apply to this PRN

1 = Information in thethis currentGPS ISM Packet does apply to this PRN

Object Type: <blank><u>Info-Only</u>

IS:

The applicability of each PRN shall be indicated by:

0 = Information in this GPS ISM Packet does not apply to this PRN

1 = Information in this GPS ISM Packet does apply to this PRN

Object Type: Info-Only

Rationale:

10/25/2024: Per Govt AWG, ISD Subpackets were removed from ISM Message terminology. (T. Anthony) 9/4/2024 Determined that the use of the GPS ISD Subpacket changes how this paragraph should be worded. (T. Anthony)

IS200-1815:

Section Number:

30.3.3.10.1.2.2.11.0-3

WAS:

Table 30-XIc PRN Mapping

Redlines:

Table 30-XIc GPS PRN Inclusion Mask Mapping

IS:

Table 30-XIc GPS PRN Inclusion Mask Mapping

Rationale:

10/25/2024 CRM #55 While discussing the bit numbers took in comment to change the field name to GPS PRN Inclusion Mask. (T. Anthony) 04/26/2022 Reworded the Table Caption to match the reference wording in Table 30-XIa – ISM Parameters at Note **** (T. Anthony)

IS200-1816:

Section Number:

30.3.3.10.1.2.2.11.0-4

WAS:

Bits	Galileo	GLONASS	BeiDou	GPS	SBAS	QZSS	IRNSS
89	SVID 1	Freq. 1	RCN 1	PRN 1	PRN 120	PRN 183	PRN ID-1
90	SVID 2	Freq. 2	RCN 2	PRN 2	PRN 121	PRN 184	PRN ID-2
91	SVID 3	Freq. 3	RCN 3	PRN 3	PRN 122	PRN 185	PRN ID-3
92	SVID 4	Freq. 4	RCN 4	PRN 4	PRN 123	PRN 186	PRN ID-4
93	SVID 5	Freq. 5	RCN 5	PRN 5	PRN 124	PRN 187	PRN ID-5
94	SVID 6	Freq. 6	RCN 6	PRN 6	PRN 125	PRN 188	PRN ID-6
95	SVID 7	Freq. 7	RCN 7	PRN 7	PRN 126	PRN 189	PRN ID-7
96	SVID 8	Freq. 8	RCN 8	PRN 8	PRN 127	PRN 190	Reserved
97	SVID 9	Freq. 9	RCN 9	PRN 9	PRN 128	PRN 191	Reserved
98	SVID 10	Freq. 10	RCN 10	PRN 10	PRN 129	PRN 192	Reserved
99	SVID 11	Freq. 11	RCN 11	PRN 11	PRN 130	PRN 193	Reserved
100	SVID 12	Freq. 12	RCN 12	PRN 12	PRN 131	PRN 194	Reserved
101	SVID 13	Freq. 13	RCN 13	PRN 13	PRN 132	PRN 195	Reserved
102	SVID 14	Freq. 14	RCN 14	PRN 14	PRN 133	PRN 196	Reserved
103	SVID 15	Freq. 15	RCN 15	PRN 15	PRN 134	PRN 197	Reserved
104	SVID 16	Freq. 16	RCN 16	PRN 16	PRN 135	PRN 198	Reserved
105	SVID 17	Freq. 17	RCN 17	PRN 17	PRN 136	PRN 199	Reserved
106	SVID 18	Freq. 18	RCN 18	PRN 18	PRN 137	PRN 200	Reserved
107	SVID 19	Freq. 19	RCN 19	PRN 19	PRN 138	PRN 201	Reserved
108	SVID 20	Freq. 20	RCN 20	PRN 20	PRN 139	PRN 202	Reserved
109	SVID 21	Freq. 21	RCN 21	PRN 21	PRN 140	Reserved	Reserved
110	SVID 22	Freq. 22	RCN 22	PRN 22	PRN 141	Reserved	Reserved
111	SVID 23	Freq. 23	RCN 23	PRN 23	PRN 142	Reserved	Reserved
112	SVID 24	Freq. 24	RCN 24	PRN 24	PRN 143	Reserved	Reserved
113	SVID 25	Freq. 25	RCN 25	PRN 25	PRN 144	Reserved	Reserved
114	SVID 26	Freq. 26	RCN 26	PRN 26	PRN 145	Reserved	Reserved
115	SVID 27	Freq. 27	RCN 27	PRN 27	PRN 146	Reserved	Reserved
116	SVID 28	Freq. 28	RCN 28	PRN 28	PRN 147	Reserved	Reserved
117	SVID 29	Freq. 29	RCN 29	PRN 29	PRN 148	Reserved	Reserved
118	SVID 30	Freq. 30	RCN 30	PRN 30	PRN 149	Reserved	Reserved
119	SVID 31	Freq. 31	RCN 31	PRN 31	PRN 150	Reserved	Reserved
120	SVID 32	Freq. 32	RCN 32	PRN 32	PRN 151	Reserved	Reserved
121	SVID 33	Reserved	RCN 33	PRN 33	PRN 152	Reserved	Reserved
122	SVID 34	Reserved	RCN 34	PRN 34	PRN 153	Reserved	Reserved
123	SVID 35	Reserved	RCN 35	PRN 35	PRN 154	Reserved	Reserved
124	SVID 36	Reserved	RCN 36	PRN 36	PRN 155	Reserved	Reserved
125	Reserved	Reserved	RCN 37	PRN 37	PRN 156	Reserved	Reserved
126	Reserved	Reserved	Reserved	PRN 38	PRN 157	Reserved	Reserved
127	Reserved	Reserved	Reserved	PRN 39	PRN 158	Reserved	Reserved
128	Reserved	Reserved	Reserved	PRN 40	Reserved	Reserved	Reserved
129	Reserved	Reserved	Reserved	PRN 41	Reserved	Reserved	Reserved
130	Reserved	Reserved	Reserved	PRN 42	Reserved	Reserved	Reserved
131	Reserved	Reserved	Reserved	PRN 43	Reserved	Reserved	Reserved
132	Reserved	Reserved	Reserved	PRN 44	Reserved	Reserved	Reserved
133	Reserved	Reserved	Reserved	PRN 45	Reserved	Reserved	Reserved

for Pu	ublic Stakeho	older Review	Only – 22-OCT-2024

					101 FU	ione Stakeno	Sluer Review
134	Reserved	Reserved	Reserved	PRN 46	Reserved	Reserved	Reserved
135	Reserved	Reserved	Reserved	PRN 47	Reserved	Reserved	Reserved
136	Reserved	Reserved	Reserved	PRN 48	Reserved	Reserved	Reserved
137	Reserved	Reserved	Reserved	PRN 49	Reserved	Reserved	Reserved
138	Reserved	Reserved	Reserved	PRN 50	Reserved	Reserved	Reserved
139	Reserved	Reserved	Reserved	PRN 51	Reserved	Reserved	Reserved
140	Reserved	Reserved	Reserved	PRN 52	Reserved	Reserved	Reserved
141	Reserved	Reserved	Reserved	PRN 53	Reserved	Reserved	Reserved
142	Reserved	Reserved	Reserved	PRN 54	Reserved	Reserved	Reserved
143	Reserved	Reserved	Reserved	PRN 55	Reserved	Reserved	Reserved
144	Reserved	Reserved	Reserved	PRN 56	Reserved	Reserved	Reserved
145	Reserved	Reserved	Reserved	PRN 57	Reserved	Reserved	Reserved
146	Reserved	Reserved	Reserved	PRN 58	Reserved	Reserved	Reserved
147	Reserved	Reserved	Reserved	PRN 59	Reserved	Reserved	Reserved
148	Reserved	Reserved	Reserved	PRN 60	Reserved	Reserved	Reserved
149	Reserved	Reserved	Reserved	PRN 61	Reserved	Reserved	Reserved
150	Reserved	Reserved	Reserved	PRN 62	Reserved	Reserved	Reserved
151	Reserved	Reserved	Reserved	PRN 63	Reserved	Reserved	Reserved
SVID = Space Vehicle ID							
Freq. = Carrier Frequency Number							
RCN = Ranging Code Number							
PRN = Pseud	orandom Noise	Number					

Redlines:

Bits	Galileo	GLONASS	BeiDou	GPS PRN	SBAS	QZSS	IRNSS
<u>8955</u>	SVID-1	Freq. 1	RCN 1	PRN 1	PRN 120	PRN 183	PRN ID-1
<u>9056</u>	SVID-2	Freq. 2	RCN-2	PRN 2	PRN 121	PRN 184	PRN ID-2
<u>9157</u>	SVID-3	Freq. 3	RCN 3	PRN 3	PRN 122	PRN 185	PRN ID-3
<u>9258</u>	SVID-4	Freq. 4	RCN-4	PRN 4	PRN 123	PRN 186	PRN ID-4
<u>9359</u>	SVID 5	Freq. 5	RCN 5	PRN 5	PRN 124	PRN 187	PRN ID-5
<u>9460</u>	SVID-6	Freq. 6	RCN 6	PRN 6	PRN 125	PRN 188	PRN ID-6
<u>9561</u>	SVID 7	Freq. 7	RCN 7	PRN 7	PRN 126	PRN 189	PRN ID-7
<u>9662</u>	SVID 8	Freq. 8	RCN 8	PRN 8	PRN 127	PRN 190	Reserved
<u>9763</u>	SVID 9	Freq. 9	RCN 9	PRN 9	PRN 128	PRN 191	Reserved
98 64	SVID 10	Freq. 10	RCN 10	PRN 10	PRN 129	PRN 192	Reserved
99 65	SVID-11	Freq. 11	RCN 11	PRN 11	PRN 130	PRN 193	Reserved
100 66	SVID-12	Freq. 12	RCN 12	PRN 12	PRN 131	PRN 194	Reserved
101 67	SVID-13	Freq. 13	RCN 13	PRN 13	PRN 132	PRN 195	Reserved
102 68	SVID 14	Freq. 14	RCN 14	PRN 14	PRN 133	PRN 196	Reserved
103 69	SVID-15	Freq. 15	RCN 15	PRN 15	PRN 134	PRN 197	Reserved
10305 104 70	SVID 15 SVID 16	Freq. 16	RCN 16	PRN 16	PRN 135	PRN 198	Reserved
$\frac{10470}{10571}$	SVID 17	Freq. 17	RCN 17	PRN 17	PRN 135	PRN 199	Reserved
$\frac{10571}{10672}$	SVID 17 SVID 18	Freq. 18	RCN 18	PRN 18	PRN 137	PRN 200	Reserved
$\frac{10072}{10773}$	<u>SVID 18</u> SVID 19	Freq. 19	RCN 19	PRN 18 PRN 19	PRN 137 PRN 138	PRN 200	_
10773 108 74	SVID-19 SVID-20	Freq. 19 Freq. 20	RCN 20	PRN 19 PRN 20	PRN 130	PRN 201 PRN 202	Reserved Reserved
<u>+10874</u> +10975				PRN 20 PRN 21			
	SVID 22	Freq. 21	RCN 21		PRN 140	Reserved	Reserved
<u>11076</u>	SVID 22	Freq. 22	RCN 22	PRN 22	PRN 141	Reserved	Reserved
<u>11177</u>	SVID-23	Freq. 23	RCN 23	PRN 23	PRN 142	Reserved	Reserved
<u>11278</u>	SVID 24	Freq. 24	RCN 24	PRN 24	PRN 143	Reserved	Reserved
<u>11379</u>	SVID-25	Freq. 25	RCN-25	PRN 25	PRN 144	Reserved	Reserved
<u>11480</u>	SVID-26	Freq. 26	RCN-26	PRN 26	PRN 145	Reserved	Reserved
<u>11581</u>	SVID-27	Freq. 27	RCN 27	PRN 27	PRN 146	Reserved	Reserved
<u>11682</u>	SVID-28	Freq. 28	RCN-28	PRN 28	PRN 147	Reserved	Reserved
<u>11783</u>	SVID-29	Freq. 29	RCN 29	PRN 29	PRN 148	Reserved	Reserved
<u>11884</u>	SVID 30	Freq. 30	RCN 30	PRN 30	PRN 149	Reserved	Reserved
<u>11985</u>	SVID 31	Freq. 31	RCN 31	PRN 31	PRN 150	Reserved	Reserved
<u>12086</u>	SVID 32	Freq. 32	RCN 32	PRN 32	PRN 151	Reserved	Reserved
<u>12187</u>	SVID 33	Reserved	RCN 33	PRN 33	PRN 152	Reserved	Reserved
<u>12288</u>	SVID-34	Reserved	RCN-34	PRN 34	PRN 153	Reserved	Reserved
<u>123</u> 89	SVID 35	Reserved	RCN 35	PRN 35	PRN 154	Reserved	Reserved
<u>12490</u>	SVID 36	Reserved	RCN 36	PRN 36	PRN 155	Reserved	Reserved
<u>12591</u>	Reserved	Reserved	RCN 37	PRN 37	PRN 156	Reserved	Reserved
126 92	Reserved	Reserved	Reserved	PRN 38	PRN 157	Reserved	Reserved
127 93	Reserved	Reserved	Reserved	PRN 39	PRN 158	Reserved	Reserved
128 94	Reserved	Reserved	Reserved	PRN 40	Reserved	Reserved	Reserved
129 95	Reserved	Reserved	Reserved	PRN 41	Reserved	Reserved	Reserved
130 96	Reserved	Reserved	Reserved	PRN 42	Reserved	Reserved	Reserved
13090 131 95	Reserved	Reserved	Reserved	PRN 43	Reserved	Reserved	Reserved
132 98	Reserved	Reserved	Reserved	PRN 44	Reserved	Reserved	Reserved
133 99	Reserved	Reserved	Reserved	PRN 45	Reserved	Reserved	Reserved
133 99 134 100	Reserved	Reserved	Reserved	PRN 45 PRN 46	Reserved	Reserved	Reserved
	-						
<u>135101</u> 136102	Reserved Reserved	Reserved Reserved	Reserved	PRN 47 PRN 48	Reserved Reserved	Reserved Reserved	Reserved Reserved
<u>136102</u> 127102	Reserved Reserved	Reserved Reserved	Reserved	PRN 48 DRN 40	Reserved Reserved	Reserved Reserved	Reserved Reserved
<u>137103</u>	Reserved Decembed	Reserved Reserved	Reserved	PRN 49	Reserved	Reserved	Reserved
<u>138104</u>	Reserved	Reserved	Reserved	PRN 50	Reserved	Reserved	Reserved
<u>139105</u>	Reserved	Reserved	Reserved	PRN 51	Reserved	Reserved	Reserved
<u>140106</u>	Reserved	Reserved	Reserved	PRN 52	Reserved	Reserved	Reserved
<u>141107</u>	Reserved	Reserved	Reserved	PRN 53	Reserved	Reserved	Reserved
<u>142108</u>	Reserved	Reserved	Reserved	PRN 54	Reserved	Reserved	Reserved
<u>143109</u>	Reserved	Reserved	Reserved	PRN 55	Reserved	Reserved	Reserved
<u>144110</u>	Reserved	Reserved	Reserved	PRN 56	Reserved	Reserved	Reserved
			Reserved	PRN 57	Reserved	Reserved	Reserved

					101 1 0	ione Staken	Juci Keview
Bits	Galileo	GLONASS	BeiDou	GPS <u>PRN</u>	SBAS	QZSS	IRNSS
<u>146112</u>	Reserved	Reserved	Reserved	PRN 58	Reserved	Reserved	Reserved
<u>147113</u>	Reserved	Reserved	Reserved	PRN 59	Reserved	Reserved	Reserved
<u>148114</u>	Reserved	Reserved	Reserved	PRN 60	Reserved	Reserved	Reserved
<u>149115</u>	Reserved	Reserved	Reserved	PRN 61	Reserved	Reserved	Reserved
<u>150116</u>	Reserved	Reserved	Reserved	PRN 62	Reserved	Reserved	Reserved
<u>151117</u>	Reserved	Reserved	Reserved	PRN 63	Reserved	Reserved	Reserved
SVID = Space Vehicle ID							
Freq. = Carrier Frequency Number							
RCN = Ranging Code Number							
PRN = Pseud	PRN = Pseudorandom Noise Number						
<u>151117</u> SVID = Space Freq. = Carri RCN = Rang	Reserved Reserved Revenicle ID Frequency N Fing Code Numb	Reserved Reserved umber ver	Pasarvad		Pasarvad	Pasarvad	Dosor

IS	:

Bits	GPS PRN
55	PRN 1
56	PRN 2
57	PRN 3
58	PRN 4
59	PRN 5
60	PRN 6
61	PRN 7
62	PRN 8
63	PRN 9
64	PRN 10
65	PRN 11
66	PRN 12
67	PRN 13
68	PRN 14
69	PRN 15
70	PRN 16
71	PRN 17
72	PRN 18
73	PRN 19
74	PRN 20
75	PRN 21
76	PRN 22
77	PRN 23
78	PRN 24
79	PRN 25
80	PRN 26
81	PRN 27
82	PRN 28
83	PRN 29
84	PRN 30
85	PRN 31
86	PRN 32
87	PRN 33
88	PRN 34
89	PRN 35
90	PRN 36
91	PRN 37
92	PRN 38

Bits	GPS PRN
93	PRN 39
94	PRN 40
95	PRN 41
96	PRN 42
97	PRN 43
98	PRN 44
99	PRN 45
100	PRN 46
101	PRN 47
102	PRN 48
103	PRN 49
104	PRN 50
105	PRN 51
106	PRN 52
107	PRN 53
108	PRN 54
109	PRN 55
110	PRN 56
111	PRN 57
112	PRN 58
113	PRN 59
114	PRN 60
115	PRN 61
116	PRN 62
117	PRN 63
PRN = Pseudo	brandom Noise Number

Rationale:

10/25/2024 CRM #55 While discussing the bit numbers took in comment to change the 2nd column title to GPS PRN (T. Anthony)

10/4/2024 Update the bit numbers for the PRN Inclusion Mask to support the new GPS ISD data starting point (T. Anthony)

04/26/2022 Update the Mask pattern since the message has shifted right 4 bits to bits 89 through 151 becomes 93 through 155 (T. Anthony)

11/22/2022 A commenter suggested removing all bits from the PRN Masks except for GPS. SMEs considered all foreign GNSS systems should be removed from the PRN Masks but finally decided that a special not justifying the SBAS mapping could not be agreed up and SBAS was removed – leaving only the GPS.SV mapping. (T. Anthony)

IS200-2129:

Insertion after object IS200-1793

Section Number:

30.3.3.10.1.2.2.12

WAS:

<INSERTED OBJECT>

Redlines:

Object Heading 30.3.3.10.1.2.2.12 <u>Reserved for ISM</u> *Object Type:* <u>Header</u>

IS:

Object Heading 30.3.3.10.1.2.2.12 Reserved for ISM *Object Type*: Header

Rationale:

As part of the Pconst to Rconst Conversion, the message format has changed to have bits reserved for ISM use. (T. Anthony)

IS200-2130:

Insertion below object IS200-2129

Section Number:

30.3.3.10.1.2.2.12.0-1

WAS:

<INSERTED OBJECT>

Redlines:

Bits 118 through 204 of the GPS ISM Packet are reserved for future ISD use. *Object Type*: Info-Only

IS:

Bits 118 through 204 of the GPS ISM Packet are reserved for future ISD use. *Object Type*: Info-Only

Rationale:

10/25/2024: Per Govt AWG, ISD Subpackets were removed from ISM Message terminology. (T. Anthony) 10/9/2024 the refactoring agreement reached on 10/4/2024 places the ISM CRC in the GPS ISD Subpacket, but the CRC itself covers the entire ISM Packet, including the GNSS ID. (T. Anthony)

CRM #56 9/27/24 Fixed capitalization of "The" in the middle of the sentence. (T. Anthony)

08/21/2024 At TIM, decided to repackage the ISM Parameters into the ISM Packet which changed most bits and replaced many occurrences of MT-40 with ISM Packet (T. Anthony)

As part of the Pconst to Rconst Conversion, the message format has bits reserved for ISM use. (T. Anthony)

IS200-1818:

Section Number:

30.3.3.10.1.2.2.13.0-1

WAS:

Bits 245 through 276 of MT-40 are a 32-bit Cyclic Redundancy Check (CRC) specific to the ISM parameters. The ISM CRC will cover only the ISM parameters in Message Type 40, (Bits 39 to 244). Refer to DO-246E-Change 1 document for more details on the ISM CRC. *Object Type*:

blank>

Redlines:

Bits 245205 through 276236 of MT 40the are GPS ISM Packet is a 32-bit Cyclic Redundancy Check (CRC) specific to the ISMISD parameters.in The ISM CRCPacket. will This cover CRC onlycovers the ISM parameters.data in Message Type 40, (Bits 39 to 244). Refer to DO 246E Change bits 1 document for more through details 204 on in the GPS ISM CRCPacket.

Object Type: <<u>blank></u><u>Info-Only</u>

IS:

Bits 205 through 236 of the GPS ISM Packet is a 32-bit Cyclic Redundancy Check (CRC) specific to the ISD in the ISM Packet. This CRC covers the data in bits 1 through 204 in the GPS ISM Packet. *Object Type*: Info-Only

Rationale:

10/25/2024: Per Govt AWG, ISD Subpackets were removed from ISM Message terminology. (T. Anthony)

10/15/2024 Set the Object Type for all ISM related paragraphs with blank Object Type. (T. Anthony)

8/21/2024 At TIM, decided to repackage the ISM Parameters into an ISM Packet which changes bit numbers and some references from MT-40 to ISM Packet (T. Anthony)

4/25/2022 Bit range was confusing using "nn to nn" form so converted to "nn through nn" to include the upper bound as always intended (T. Anthony)

As of 6/6/2022, removed the comma just before the "(bits nn through nn)" and converted the "Bits" to lower case (T. Anthony)

IS200-2136: Insertion after object IS200-1818

Section Number: 30.3.3.10.1.15.0-2

WAS: </br><INSERTED OBJECT>

Redlines:

This sequence of bits and the ISM CRC may be represented as polynomials of a bit position operator X (the powers of which denote the distance of the bit from the end of the applicable bit sequence) with coefficients from the Galois field of two elements, or GF(2). GF(2) is the finite field constructed on the set $\{0,1\}$ and the operations of modulo-2 addition and modulo-2 multiplication. In this representation, the CRC is the remainder polynomial r(X) left over from the polynomial division of the ISM Packet bits 1 through 204 (right-padded with 32 zeros and represented as $m(X) \cdot X^{32}$) by a generator polynomial g(X). The generator polynomial, g(X), which does not depend on the specific ISM Packet data, is:

 $g(X) = X^{32} + X^{31} + X^{24} + X^{22} + X^{16} + X^{14} + X^8 + X^7 + X^5 + X^3 + X + 1$

If the terms b₁ through b₂₀₄ signify bits 1 through 204 of the GPS ISM Packet, the information field, m(X), is:

 $\underline{m}(X) = b_1 X^{203} + b_2 X^{202} + b_3 X^{201} + \dots + b_{203} X + b_{204}$

If the terms b₂₀₅ through b₂₃₆ signify bits 205 through 236 of the GPS ISM Packet, the remainder polynomial, r(X), is:

 $\underline{r(X) = b_{205}X^{31} + b_{206}X^{30} + b_{207}X^{29} + \dots + b_{235}X + b_{236}}$

The ISD in the GPS ISM Packet is valid when the ISM CRC matches r(X) in the following equation:

 $\underline{r(X)} = m(X) \cdot X^{32} \mod g(X)$

Object Type: <u>Requirement</u>

IS:

This sequence of bits and the ISM CRC may be represented as polynomials of a bit position operator X (the powers of which denote the distance of the bit from the end of the applicable bit sequence) with coefficients from the Galois field of two elements, or GF(2). GF(2) is the finite field constructed on the set $\{0,1\}$ and the operations of modulo-2 addition and modulo-2 multiplication. In this representation, the CRC is the remainder polynomial r(X) left over from the polynomial division of the ISM Packet bits 1 through 204 (right-padded with 32 zeros and represented as $m(X) \cdot X^{32}$) by a generator polynomial g(X). The generator polynomial, g(X), which does not depend on the specific ISM Packet data, is:

 $g(X) = X^{32} + X^{31} + X^{24} + X^{22} + X^{16} + X^{14} + X^8 + X^7 + X^5 + X^3 + X + 1$

If the terms b_1 through b_{204} signify bits 1 through 204 of the GPS ISM Packet, the information field, m(X), is:

$$m(X) = b_1 X^{203} + b_2 X^{202} + b_3 X^{201} + \ldots + b_{203} X + b_{204}$$

If the terms b₂₀₅ through b₂₃₆ signify bits 205 through 236 of the GPS ISM Packet, the remainder polynomial, r(X), is:

$$r(X) = b_{205}X^{31} + b_{206}X^{30} + b_{207}X^{29} + \ldots + b_{235}X + b_{236}$$

The ISD in the GPS ISM Packet is valid when the ISM CRC matches r(X) in the following equation:

 $r(X) = m(X) \cdot X^{32} \mod g(X)$

Object Type: Requirement

Rationale:

10/25/2024: Per Govt AWG, ISD Subpackets were removed from ISM Message terminology. (T. Anthony) 10/9/2024: The agreement reached on 10/4, caused some wording to be changed regarding what is the ISM Packet versus the GPS ISD Subpacket. Any bit range involving 1 through 4 automatically means we have to be referring to the ISM Packet, whereas discussion of bits 205 through 236 which contain the ISM CRC are mostly referred to GPS ISD Subpacket, althrough ISM CRC's bit pattern is defined in the requirement in the preceeding paragraph. (T. Anthony) 10/7/2024 CRM #57 Removing "the entire" from the description of the ISM Packet whicih is both a noise word and a grammar mistake (T. Anthony)

8/21/2024 Encasing the ISM Parameters in the ISM Packet caused the bit numbers in the CRC formulas to be changed - dropping most superscripts, subscripts and bit numbers by 38 and re-explaining the CRC is within the ISM Packet and the CRC is on only ISM Packet contents. (T. Anthony)

11/14/2022 Final agreement at Public ICWG was to insert the CRC algorithm into the interface specifications. (T. Anthony)

IS200-2132:

Insertion after object IS200-1765

Section Number:

30.3.3.10.2

WAS:

<INSERTED OBJECT>

Redlines:

Object Heading 30.3.3.10.2 <u>Use of GPS ISM Data</u> *Object Type:* <u>Header</u>

IS:

Object Heading 30.3.3.10.2 Use of GPS ISM Data *Object Type:* Header

Rationale:

10/28/2024 Per the AWG, added GPS to indicate the following formula is only relevant to GPS signals. (T. Anthony) 10/10/2022 Create "Use of ISM Data" section to define the formula for bnom. (T. Anthony)

IS200-2133:

Insertion below object IS200-2132

Section Number:

30.3.3.10.2.0-1

WAS:

<INSERTED OBJECT>

Redlines:

To calculate the nominal pseudorange error bias (b_{nom}), use the following equation: *Object Type*: <u>Requirement</u>

IS:

To calculate the nominal pseudorange error bias (b_{nom}) , use the following equation: *Object Type*: Requirement

Rationale:

10/9/2024 Using this formula should be a Requirement (T. Anthony) 08/21/2024 It's actually bnom that is being defined and not β nom (T. Anthony) 10/10/2022 Create "Use of ISM Data" section to define the formula for bnom. (T. Anthony)

IS200-2134:

Insertion after object IS200-2133

Section Number:

30.3.3.10.2.0-2

WAS:

<INSERTED OBJECT>

Redlines:

 $\frac{b_{nom} = \beta_{nom} + \gamma_{nom} IAURA}{Object Type: Info-Only}$

IS:

 $b_{nom} = \beta_{nom} + \gamma_{nom}$ IAURA *Object Type*: Info-Only

Rationale:

10/10/2022 Create "Use of ISM Data" section to define the formula for bnom. (T. Anthony)

IS200-2135:

Insertion after object IS200-2134

Section Number:

30.3.3.10.2.0-3

WAS: </br><INSERTED OBJECT>

Redlines:

Where IAURA is defined in section 30.3.3.1.1. Object Type: Info-Only

IS:

Where IAURA is defined in section 30.3.3.1.1. *Object Type*: Info-Only

Rationale:

10/28/24 Per the AWG, made this sentence more closely match the corresponding sentences in IS-GPS-705 and IS-GPS-800. (T. Anthony) 10/10/2022 Create "Use of ISM Data" section to define the formula for bnom. (T. Anthony)

CP Status = 'In Review': 65

of inserted requirements: 5
of modified requirements: 13
of deleted requirements: 0
of TBDs: 0
of TBRs: 0
of (added/modified) effectivities: 0
of VCRM additions: 5
of VCRM modifications: 0
of VCRM deletions: 4
of descriptive texts: 21
of (added/modified) tables: 3
of (added/modified) figures: 4